

## **Buena Vista Park Capital Improvement Plan**

Community Meeting 1 February 10, 2015



Dawn Kamalanathan , Project Manager Director Of Capital & Planning Division Recreation and Park Department

Lizzy Hirsch, Landscape Architect Gabriel Meil, Landscape Architect Public Works

Buena Vista Steering Committee

# **Project Goals**

### Capital Improvement Strategy Plan: Two-Part Approach

- 1. Long Term: Establish overall magnitude of costs for entire park upgrade and restoration strategies for future big funding opportunities.
- 2. Short Term: Identify & prioritize 5+/- small (500K) high priority projects that can be funded with grant opportunities or other city funds.

**Agenda** 



Part 1: Buena Vista Park role within city context

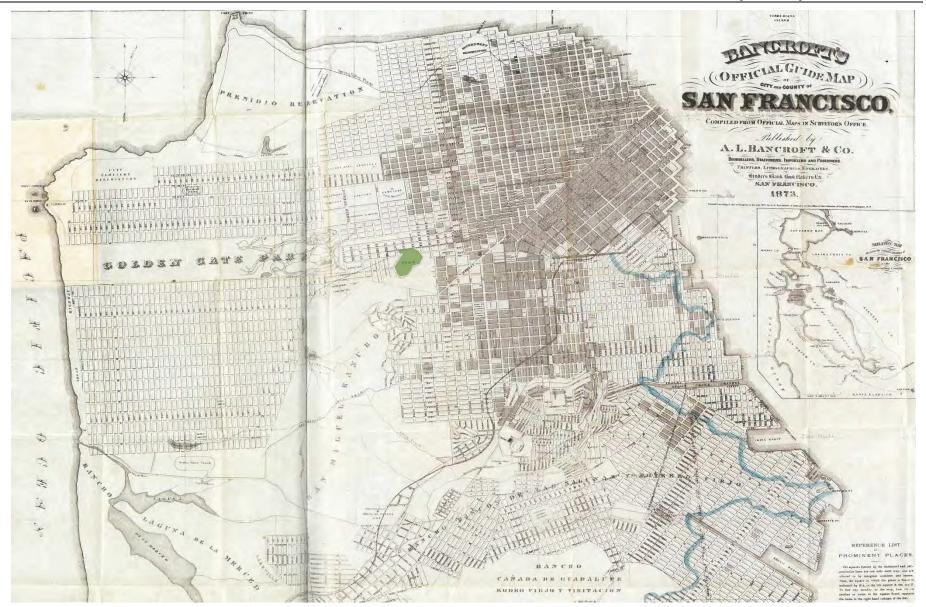
Part II: Buena Vista Park Site Assessment:

Forest, Circulation & Programs, Erosion and Irrigation

Part III: Buena Vista Park Potential Projects and Zones



### **Buena Vista Park 1873**



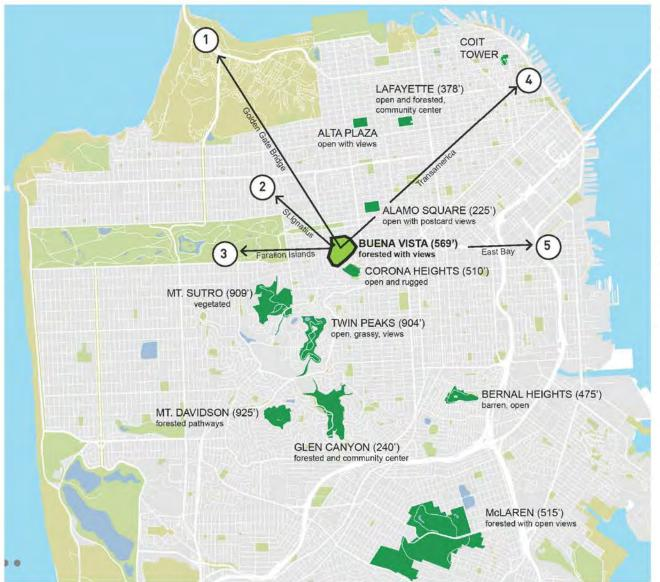


## **SF Hilltop Park Context: Buena Vista Park**















## **Buena Vista vs. Corona Heights**





### **Buena Vista Park Identity: Woodland Haven Within City**





## **Park Region Diagram**



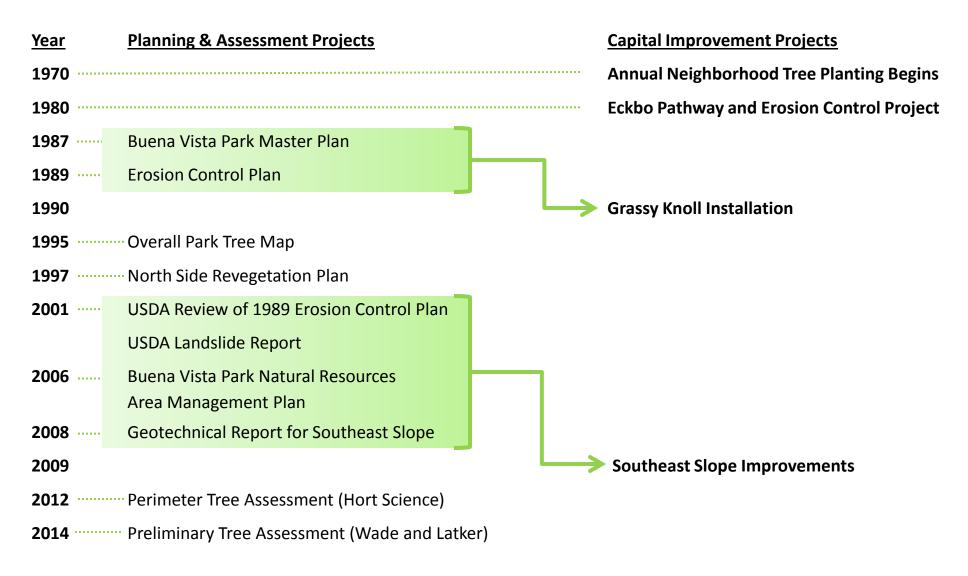




Comments?




### **Planning and Assessment Projects/ Capital Projects**





## **Tree Grouping Diagram: Cypress**





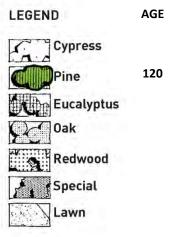


## **Tree Grouping Diagram: Pine**

**Buena Vista Park Capital Improvement Plan** 




The Monterey Pines are in serious decline and much of the existing massings are being taken over by other trees species (or nothing at all).





## **Tree Grouping Diagram: Oak**








## **Tree Grouping Diagram: Eucalyptus**








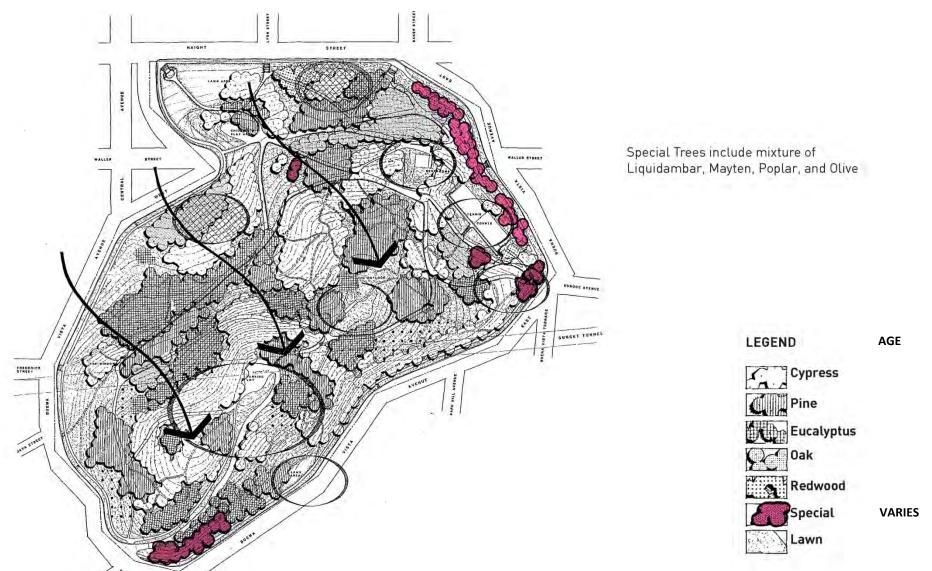
## **Tree Grouping Diagram: Redwood**





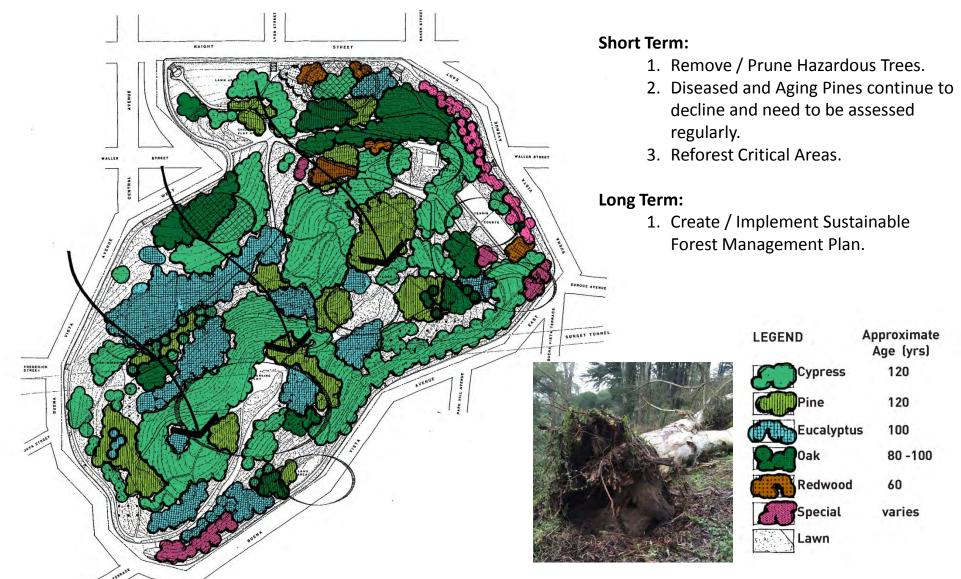


## **Tree Grouping Diagram: Special**





### **Tree Grouping Diagram: Overall & Goals**





## **Existing Circulation and Program: Primary**

**Buena Vista Park Capital Improvement Plan** 

Entry Point

Accessible Entry Point





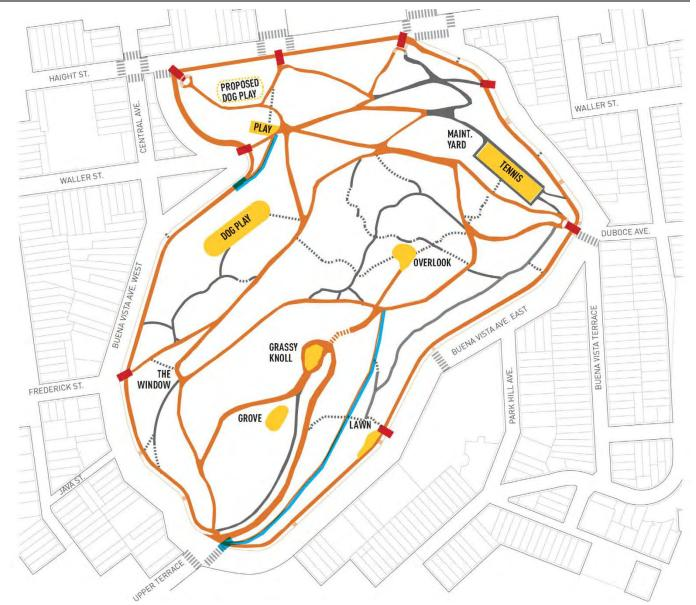


## **Existing Circulation and Program: Secondary**

**Buena Vista Park Capital Improvement Plan** 

Entry Point

Accessible Entry Point





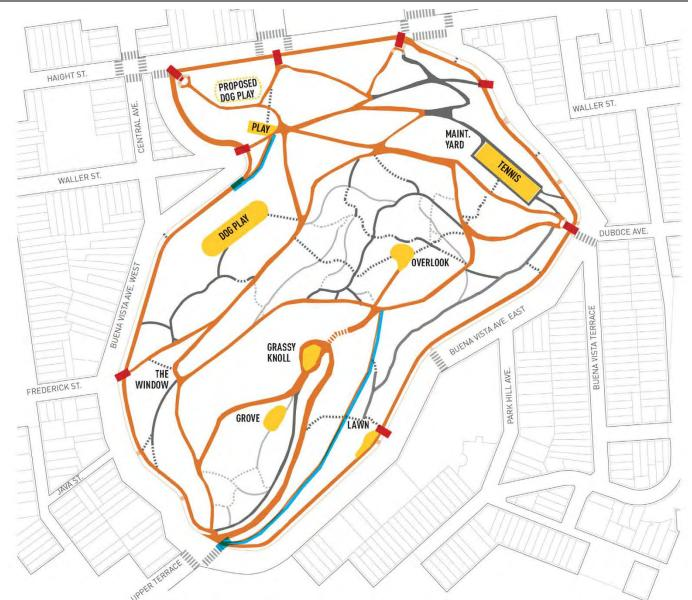


## **Existing Circulation and Program: Tertiary**

**Buena Vista Park Capital Improvement Plan** 

Entry Point

Accessible Entry Point







### **Circulation: Potential Paths to Remove**

**Buena Vista Park Capital Improvement Plan** 

Entry Point

Accessible Entry Point

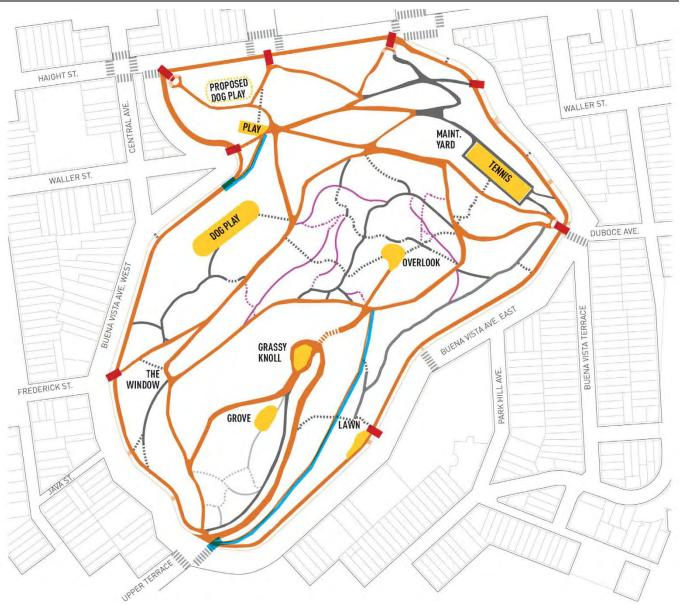
Proposed path to remove

#### **ISSUES:**

- 1. Complex Path system that is difficult to maintain.
- 2. Slopes susceptible to erosion from foot traffic and dogs.

#### **SOLUTIONS:**

- 1. Simplify path system.
- 2. Protect hillside with fencing.
- 3. Alternate dog park location.





## **Circulation and Erosion Control Areas**





### **Circulation and Erosion Control Areas**







**Erosion Fencing options** 





## **Antiquated Irrigation Diagram**

**Buena Vista Park Capital Improvement Plan** 

Existing Quick Coupler





Comments?



## **Park Region Diagram**







## **Perimeter Region**

**Buena Vista Park Capital Improvement Plan** 



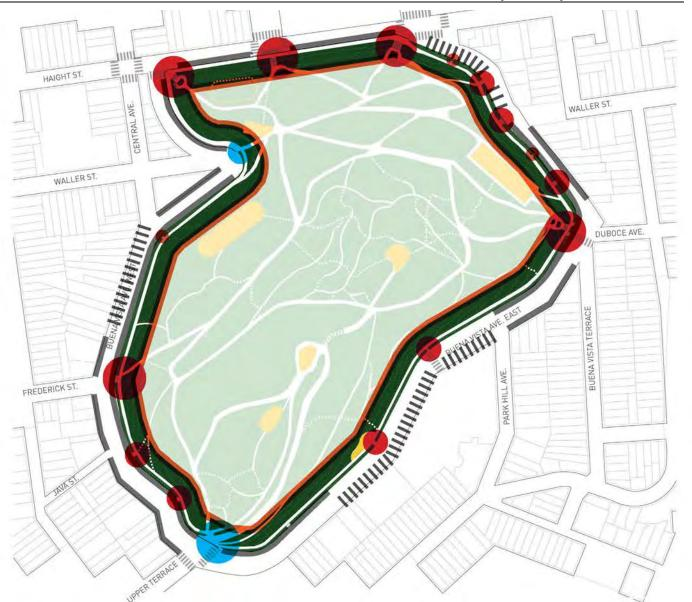




Informal "Rock Steps"

| | | | | | | Perpendicular Parking

Parallel Parking







### **Perimeter: Buena Vista East**



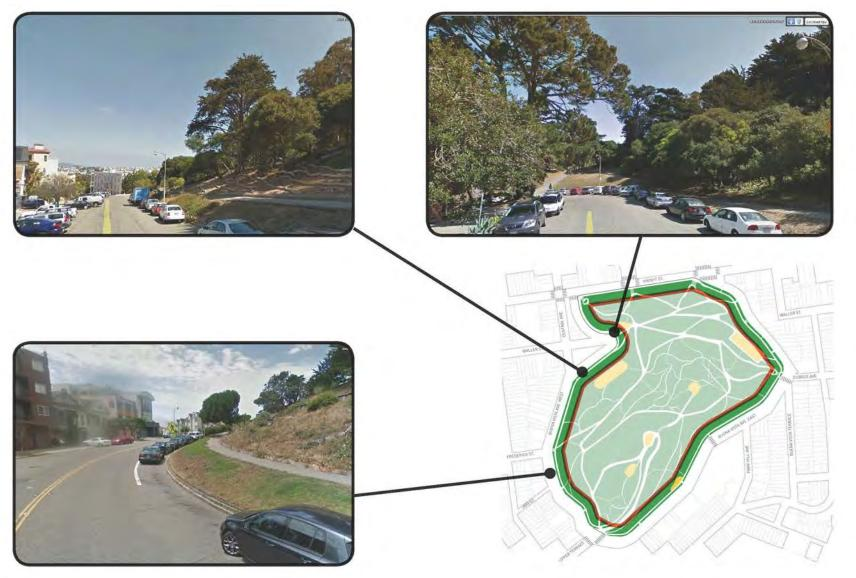


## **Perimeter: Haight**





### **Perimeter: Buena Vista West**





### **Perimeter: Character & Patterns**





PRIMARY ENTRY STAIR

**SECONDARY STAIR** 



INFORMAL "STAIR"



ERODED SLOPE, BUTTRESSED BY TEMPORARY RETAINING LOGS



PROMINADE WALK



**FAILING EDGE** 



### **Perimeter: Potential Projects**

**Buena Vista Park Capital Improvement Plan** 

#### 1. Design Goals:

- Introduce consistent edge treatment along roadway
- Build park identity with consistent signage/wayfinding
- Celebrate primary entries

#### 2. Infrastructure:

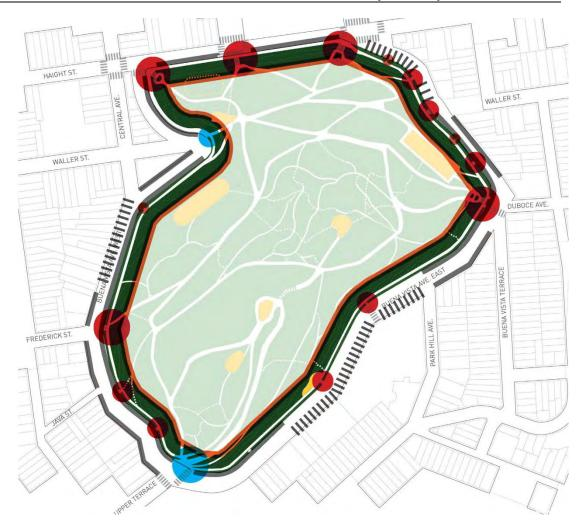
- Erosion Control
- Irrigation
- Improve compromised paths
- Introduce more "informal" stairs to deter "cutting" across perimeter berm
- Introduce lighting

#### 3. Tree Management:

- Remove hazardous trees
- Implement Forest Management Plan

#### 4. Landscape Management:

 Create attractive, consistent, droughttolerant landscape

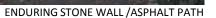




## **Woodland Region**











### **Woodland: Potential Projects**

**Buena Vista Park Capital Improvement Plan** 

#### 1. Design Goals:

- Build park identity with consistent signage/wayfinding
- Enhance "The Window"
- Prune / Manage trees to frame important vistas

#### 2. Infrastructure:

- Simplify path network and create protected erosion control areas
- Irrigation
- Renovate compromised paths
- Renovate Child Play Area
- Shift dog play area

#### 3. Tree Management:

- Remove hazardous trees
- Implement Forest Management Plan


### 4. Landscape Management:

 Create attractive, consistent, droughttolerant landscape






## **Ridge Region**





THE GROVE





THE GRASSY KNOLL



### **Ridge: Potential Projects**

**Buena Vista Park Capital Improvement Plan** 

#### 1. Design Goals:

- Build park identity with consistent signage/wayfinding
- Enhance the three gathering spots— The Overlook, Grassy Knoll, and Grove--to reflect the inherent and unique qualities of each space

#### 2. Infrastructure:

- Erosion control
- Irrigation
- Remove fallen trees
- Extend ADA path to the Overlook

#### 3. Tree Management:

- Remove hazardous trees
- Implement Forest Management Plan

#### 4. Landscape Management:

 Create attractive, consistent, drought-tolerant landscape





### **Feedback on Priorities**

**Buena Vista Park Capital Improvement Plan** 

#### **Priorities:**

- Perimeter Zone
- Woodland Zone
- Ridge Zone

#### Goals:

- Long Term: Establish overall magnitude of costs for entire park upgrade and restoration strategies for future big funding opportunities.
- 2. Short Term: Identify & prioritize 5+/-small (500K) high priority projects that can be funded with grant opportunities or other city funds.





### **Buena Vista Park Identity: Woodland Haven Within City**





# **Next Steps**

- 1. Collect and assess feedback on goals and priorities
- 2. Develop potential project scenarios for community review
- 3. Next Community Meeting Late March



Thank you!